





Oxford Geoheritage Virtual Conference n 4 - Talk 2 - Tuesday 26 May 20

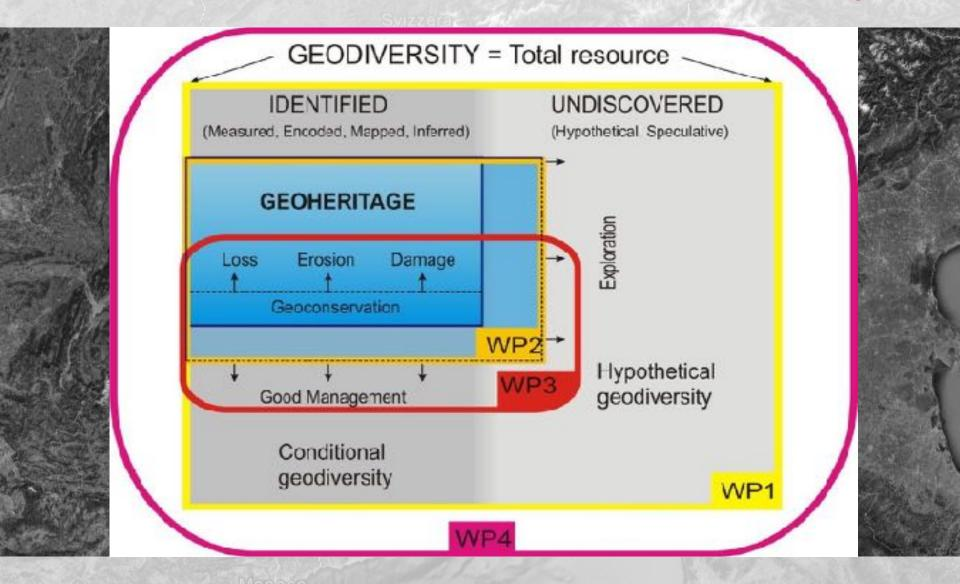
# GEOdive Project: Recognition, Mapping, Assessment and Enhancement of Geodiversity

"From Rocks To Stones, From Landforms To Landscapes"

Marco Giardino and the GEOdive team

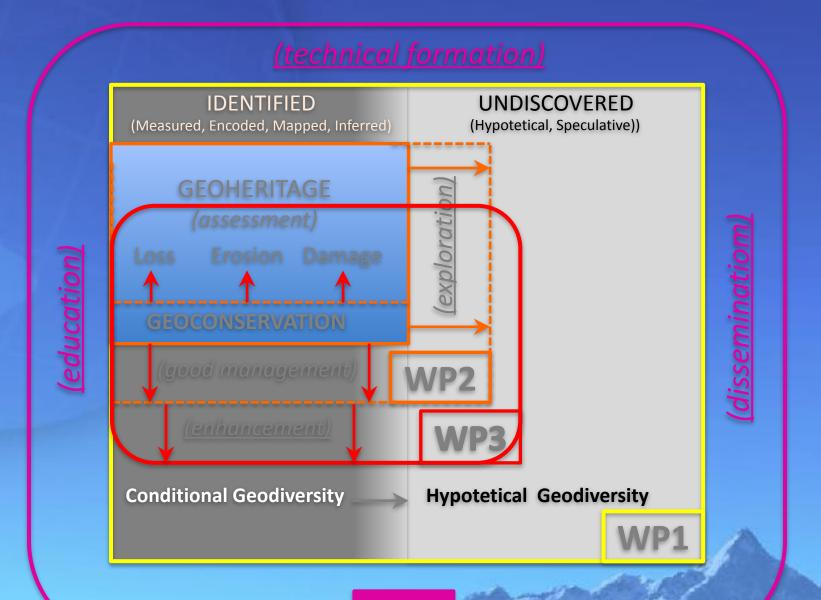
University of Torino, Italy
Earth Sciences Department – GeoSITLab Laboratory

#### 3. Concept and methods of the "GEOdive" project



4. steps of its application, with results

#### WP4. The role of OUTREACH ACTIVITIES



WP4

Technical skills for Park rangers

#### **Cultural promotion**



**Educational activities** 



## Spreading Knowledge on Cultural Geoheritage

By giving training on acknowledgement and conservation of cultural landscape to environmental managers and teachers, we started an adaptive learning process on geodiversity values, rather than imposing a fixed set of rules on geoheritage management



Relationships with Unesco Global Geoparks

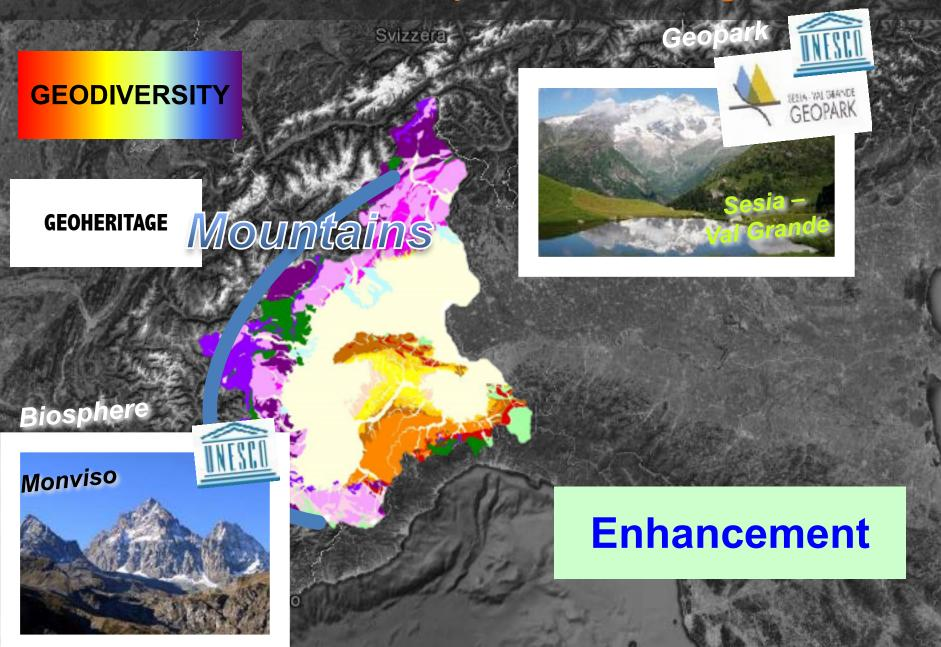


International exchanges

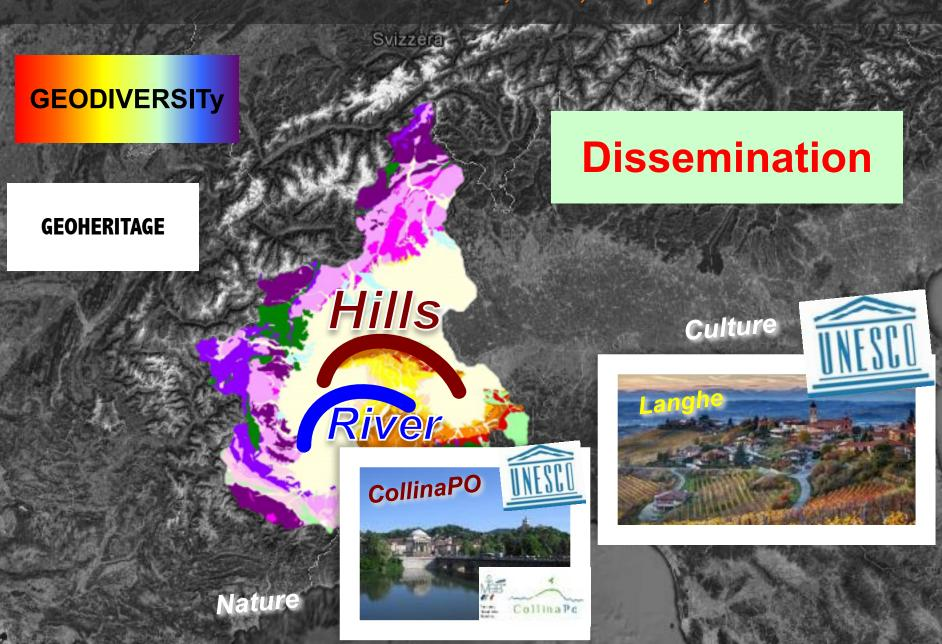
**Dissemination events** 



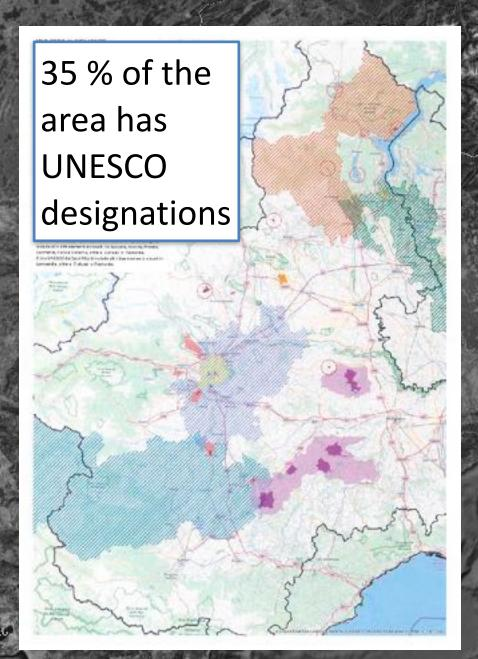
#### **OPPORTUNITIES: multiple UNESCO designations**



#### **OPPORTUNITIES: UNESCO WHS, MAB, Geopark, Creative Cities**



#### OPPORTUNITY for Piemonte as UNESCO district





Needs proper PLANNING and MANAGEMENT









### Thanks for your attention!

#### **GEOdive Project:**

Recognition, Mapping, Assessment and Enhancement of Geodiversity

"From Rocks To Stones, From Landforms To Landscapes"

Marco Giardino and the GEOdive team

University of Torino, Italy
Earth Sciences Department – GeoSITLab Laboratory

marco.giardino@unito.it